


Submitted!



Santa Ynez River Valley Groundwater Basin Western Management Area Groundwater Sustainability Agency

February 23 2022 GSA WY2022 Quarter 2 Meeting



New!

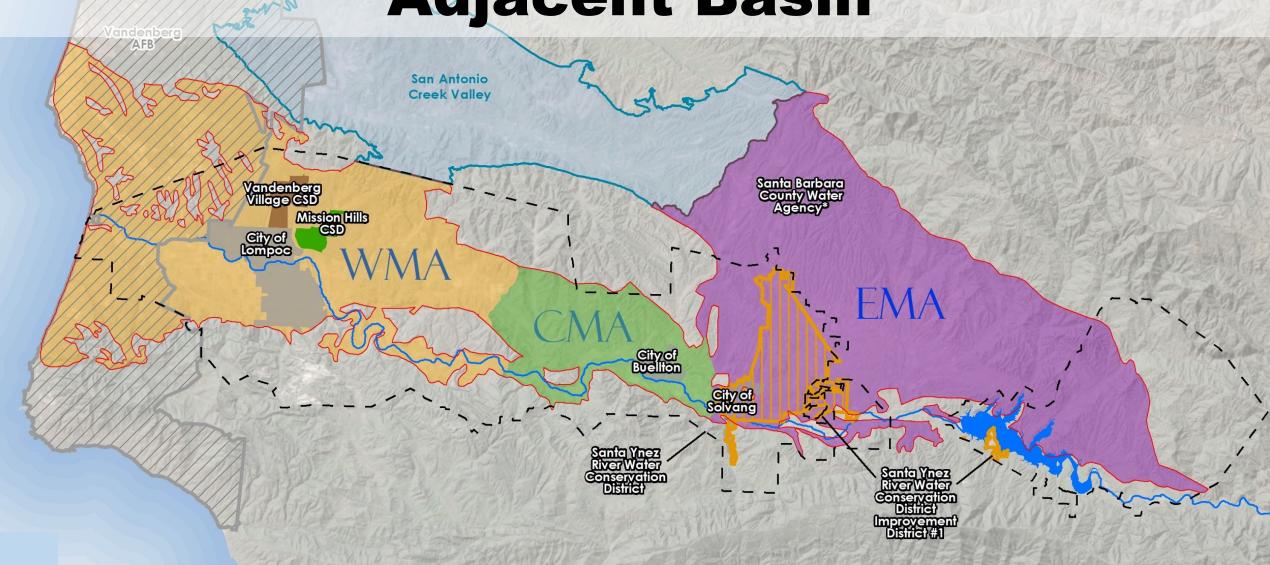
First Annual Report Water Year 2021




Agenda

- 1. GSP Submittal
- 2. First Annual Report Water Year 2021
- 3. Way Ahead/ Schedule

Basin, Management Areas, & Adjacent Basin



GSP Submitted to DWR!



1,413 pages final PDF page count including figures, appendices, and comments **Coordination Agreement – January 1**

WMA Approval – January 5 (Special Meeting)

Submitted – January 18

DWR Posted – January 31

DWR Comment Period – April 16



https://sgma.water.ca.gov/portal/gsp/preview/79

Annual Reporting

California Water Code [CWC] Section 10728:

On the April 1 following the adoption of a groundwater sustainability plan and annually thereafter, a groundwater sustainability agency shall submit a report to the department containing the following information about the basin managed in the groundwater sustainability plan:

- (a) Groundwater elevation data.
- (b) Annual aggregated data identifying groundwater extraction for the preceding water year.
- (c) Surface water supply used for or available for use for groundwater recharge or in-lieu use.
- (d) Total water use.
- (e) Change in groundwater storage.

(Added by Stats. 2014, Ch. 346, Sec. 3. (SB 1168) Effective January 1, 2015.) Due to DWR on April 1st!

Covers Previous Water Year: WY 2021

(October 2020-September 2021)

May cover previous years if not addressed in GSP.

However, GSP data generally goes through May 2021

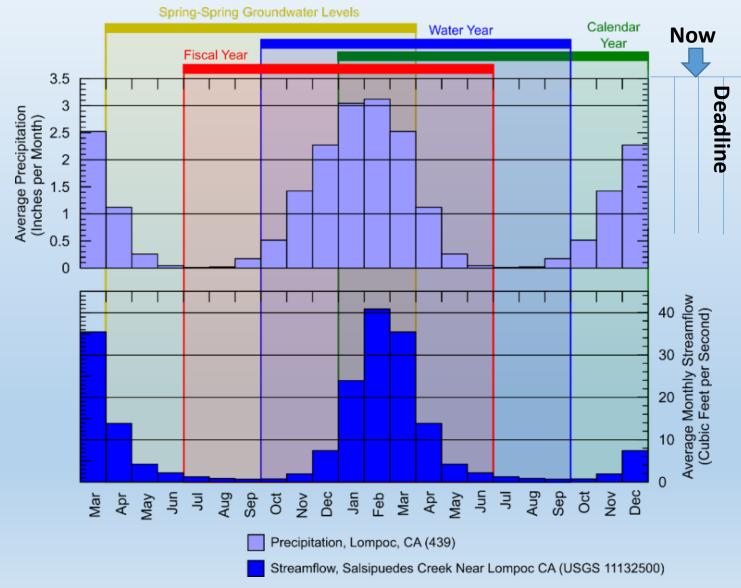
(some items only through September 2018).

Future years:

Probably will be completed during first quarter of

following water year (by December 31)

Water Year (October – September)




Water Years used to group the seasons together, especially the high precipitation and streamflow over the winter months.

Annual Report Sections

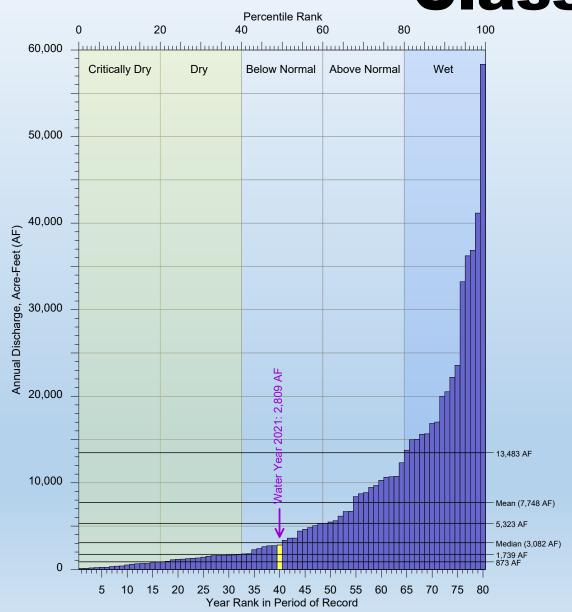
Executive Summary

- **1** General Information
- **2 Basin Conditions**
- **3 Groundwater Hydrographs and Contours**
- 4 Water Use and Surface Water
- **5 Groundwater Storage**
- 6 Progress Towards GSP Implementation and
- Sustainability
- **7 References**
- **8 Appendices**



Draft Cover Pending Approval

WY2021 Water Year Classification



Water Year 2021 Classified using same method as used in GSP, using Salispudes Creek USGS Streamflow Gage (11132500).

Finding:

WY 2021 classified as "Below Normal"...Historic Drought Continues

Note: WYs 2012-2020 All "Dry" or "Critically Dry" years except for WYs 2017 and 2019, which were "Above Normal"

Next Event – Spring 2022 Groundwater Level Collection

Next major event in the basin is the Spring 2022 groundwater level collection.

Happens in mid-March and run by the Santa Barbara County Water Agency.

Will be used in the next annual report (WY2022)!

Remainder of WY 2022 Tasks

Currently nearly half way through WY2022!

GSP outlined several tasks with a target date by end of year!

WMA GSP Implementation Projects

Project Category	Task	Туре	Completion
Completing Ongoing Field	Surveying Representative Wells	One Time	WY 2022
Investigations	SkyTEM Airborne Geophysics	One Time	WY 2022
Monitoring Network Gaps	Video Logging and Sounding Wells	One Time	WY 2023
	Groundwater Level Monitoring Wells	One Time	WY 2022
	(Outreach)		
	WQ Seawater Monitoring	Annual	Ongoing
	SW Gage Installation (planning)	One Time	WY 2023
Projects and Management Actions	Water Conservation	<u>Annual</u>	WY 2022
	Groundwater Extraction Fee Study	<mark>5 Year</mark>	WY 2022
	Feasibility Study for Recycled Water	One Time	WY 2023
	Project		
	Feasibility Study for Bioswale	One Time	WY 2023
	Stormwater Retention		
	Ban on Water Softeners	One Time	WY 2022
Improved Data Collection for	Update Well Registration Program	One Time	FY 2023-2024
Management	Well Metering Requirement	One Time	CY 2024
Data Management	Data Updates	<mark>Annual</mark>	Ongoing
Reporting and Plan Updates	SMGA WY Annual Reports	<mark>Annual</mark>	Ongoing
	SGMA Five Year Plan Assessment	5 Year	Ongoing
WQ = Water Quality, SW = Surface Water, WY = water year (October 1 – September 30), FY = fiscal year (July 1 –			
June 30), CY = calendar year (January 1 – December 31)			

Questions?

Comments can be submitted to the website:



www.santaynezwater.org